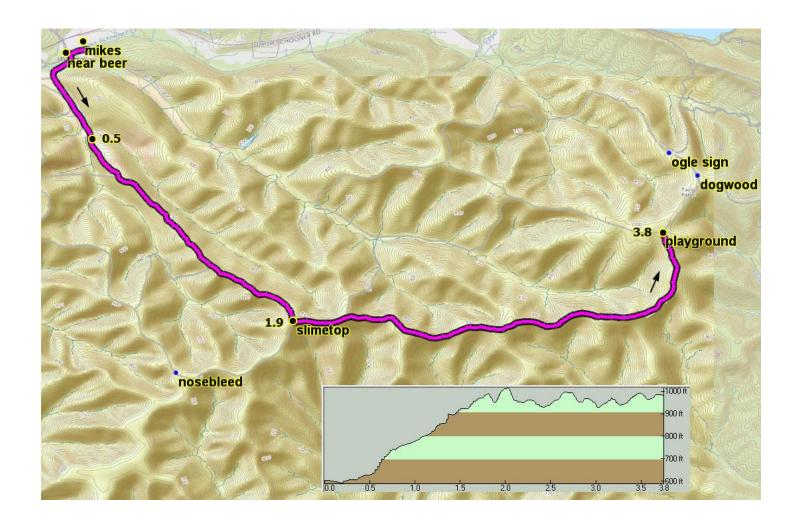
50M/50K/26.2 Detail Maps/turn-by-turn instructions

There are 10 detail maps; use this table to locate the ones you need for your distance

Table of Contents

50M	50K	26.2	Leg	From	То	Length
1	1	1	Α	Start	Playground	3.8
2	2		В	Playground	Ogle Lake	3.3
3	3		С	Ogle Lake	Hoosier's Nest	3.5
		2	D	Playground	Hesitation Point	4.5
4	4		Е	Hoosier's Nest	Hesitation Point	2.0
5	5	3	F	Hesitation Point	Aynes	3.0
6	6	4	G	Aynes	North Tower	4.0
7	7	5	Н	North Tower	Fire Tower	3.2
8	8	6	ı	Fire Tower	Playground	4.5
	9	7	J	Playground	Finish	3.8
9			D	Playground	Hesitation Point	4.5
10			F	Hesitation Point	Aynes	3.0
11			G	Aynes	North Tower	4.0
12			Н	North Tower	Fire Tower	3.2
13			ı	Fire Tower	Playground	4.5
14			J	Playground	Finish	3.8



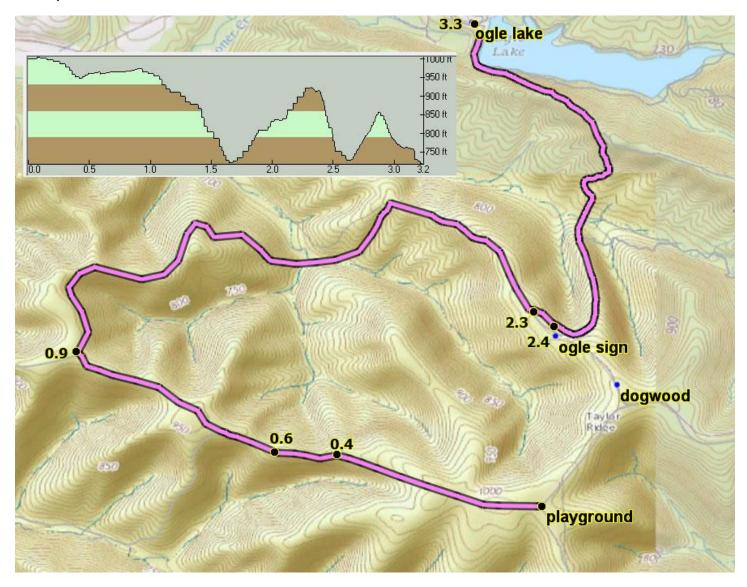
Leave Mike's and head Left/South on the gravel road; turn right when you cross the bridge

- 0.5 exit gravel road to right, up the hill by the house
- $0.6\ cross\ field\ at\ top\ of\ hill\ into\ The\ Slime\ Climb$
- 1.9 Exit the Slime; LEFT onto horse trails
- 3.8 Arrive Playground Aid

B – Playground to Ogle Lake

3.3 miles

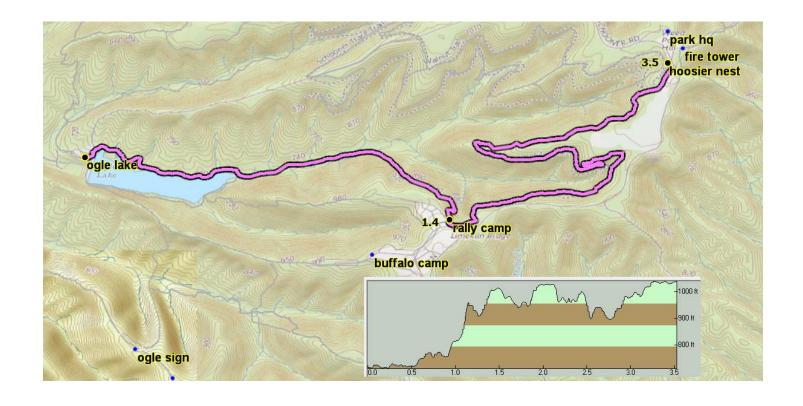
+370'/-650'



Leave Playground Aid to LEFT along campground road

- 0.4 Exit road to LEFT onto trail 9 (at toilet)
- 0.6 Stay RIGHT at split
- 0.9 Stay Right at bench
- 2.3 Stay LEFT onto single track (not straight on old 2-track
- 2.4 Stay LEFT at big sign
- 3.3 Cross Ogle Dam & find mini-aid (self-serve water only)

C - Ogle Lake to Hoosier's Nest 3.5 miles +860'/-530'

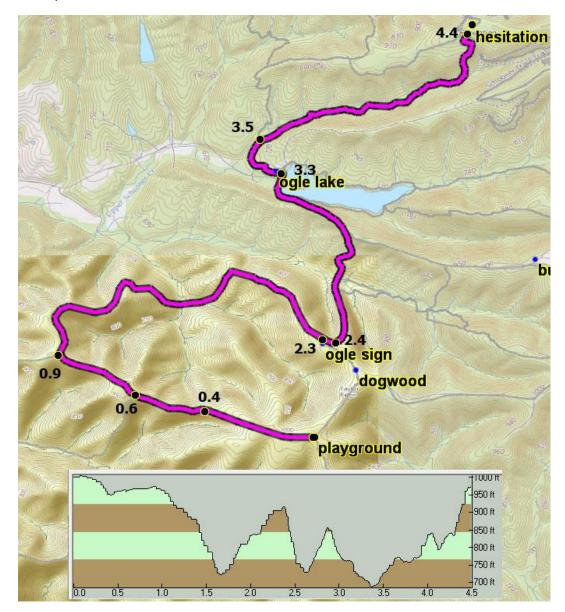


Follow Trail 7 around lake clockwise

- 1.4 Climb stairs then stay LEFT along tree line and road
- 3.5 Arrive Hoosier's Nest Aid

D - Playground to Hesitation Point

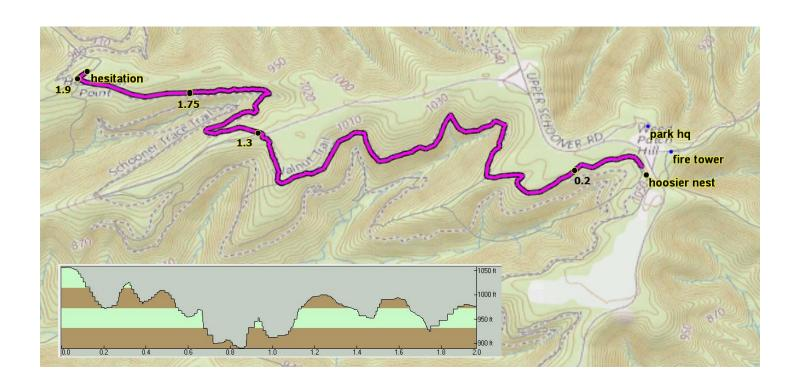
- 4.5 miles
- +720/-750



Leave Playground Aid to LEFT along campground road

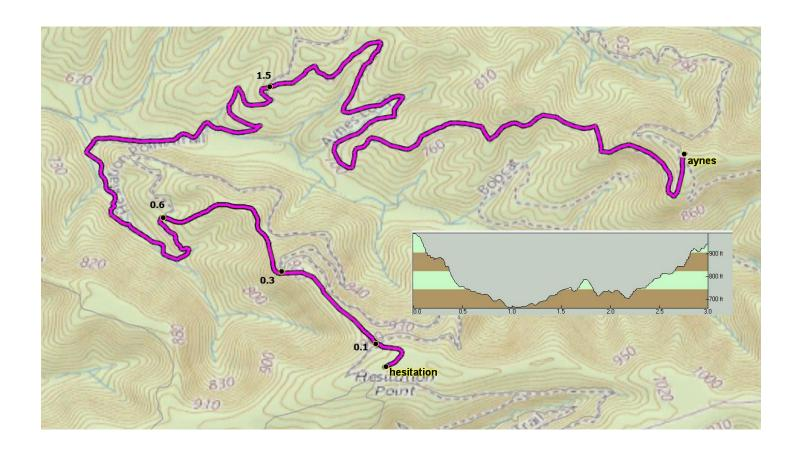
- 0.4 Exit road to LEFT onto trail 9 (at toilet)
- 0.6 Stay RIGHT at split
- 0.9 Stay Right at bench
- 2.3 Stay LEFT onto single track (not straight on old 2-track
- 2.4 Stay LEFT at big sign
- 3.3 Cross Ogle Dam then LEFT thru parking lot, pass toilets and playground onto Trail 8
- 3.5 Stay RIGHT
- 4.4 Straight thru the gate, cross the road to Hesitation Point Aid

- E Hoosier's Nest to Hesitation Point
- 2.0 miles
- +350'/-430'



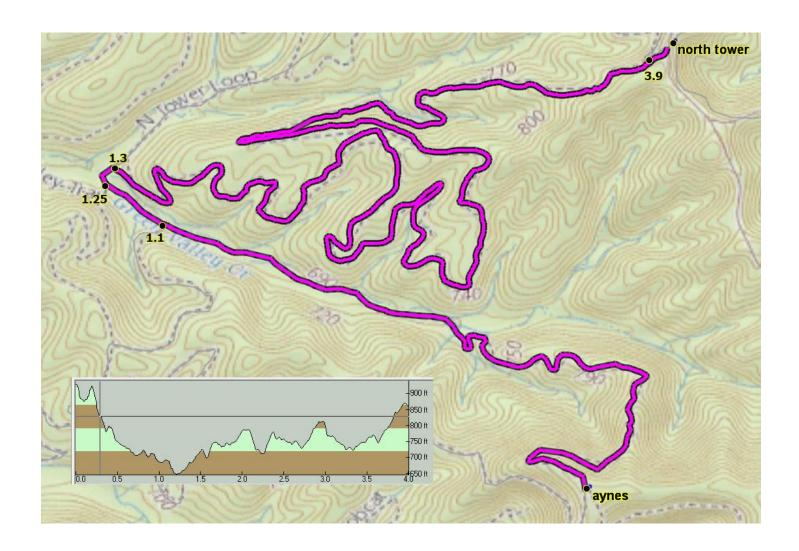
Head towards road from Aid but turn LEFT onto single track

- 0.2 Stay RIGHT
- 1.3 Cross Ogle Lake Access Road
- 1.7 Stay RIGHT
- 1.9 Turn RIGHT, cross road to Hesitation Point Aid



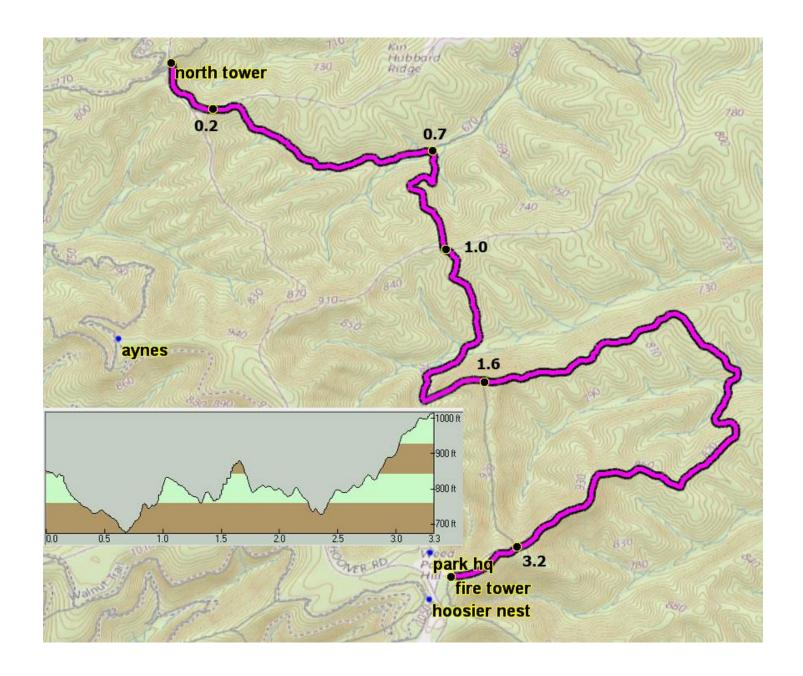
Head down the hill from Aid

- 0.1 Continue straight
- 0.3 Stay to the LEFT
- 0.6 Turn LEFT at bottom of hill
- 1.5 Turn RIGHT on Aynes loop
- 3.0 Arrive Aynes mini-aid (self-serve water only)



Continue straight across fire trail

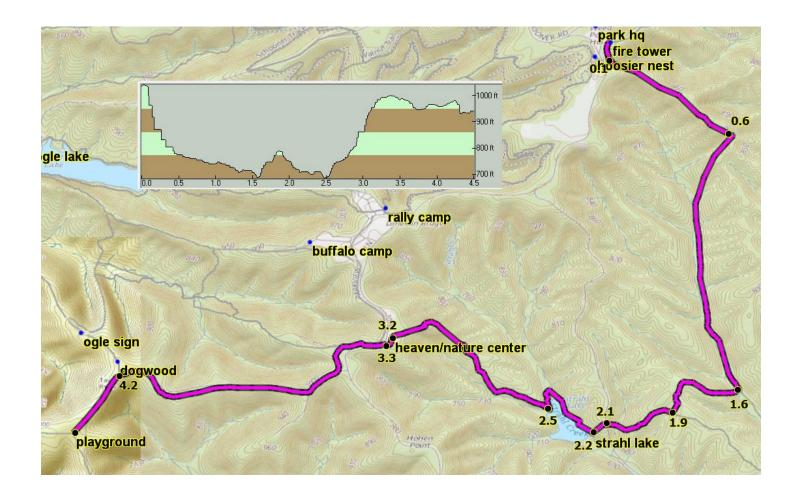
- 1.1 Stay RIGHT as trail joins from left
- 1.25 Turn RIGHT as trail joins from left
- 1.3 Turn RIGHT on Aynes MTB loop
- 3.9 Turn RIGHT, cross road (CAREFUL!) to Aid



Depart sharp RIGHT onto single track/horse trail

- 0.2 cross Abe Martin Lodge driveway
- 0.7 WATCH FOR IT: leave horse trail RIGHT cross small stream into vague single track
- 1.0 cross park road, back into the vague stuff
- 1.6 leap small split rail fence and turn LEFT; relay runners may be approaching from south
- 3.2 stay straight

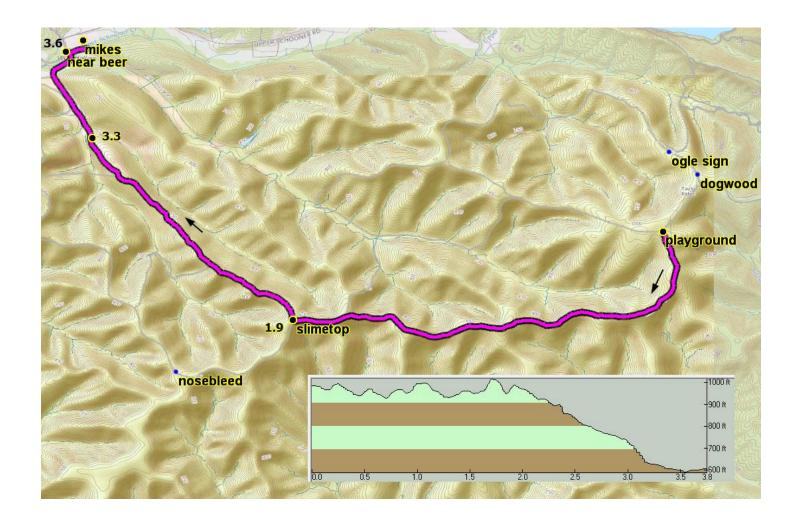
- I Fire Tower to Playground
- 4.5 miles
- +510/-600



South along park road from exchange

- 0.1 cut through gate & head down horse trail
- 0.6 turn RIGHT on horse trail
- 1.6 head right & leave horse trails across small grassy field into off-trail excitement. Soon join vague single track
- 1.9 Turn RIGHT on the old 10 O'Clock line; it's still a sorta vague single track
- 2.1 pop out of woods at Strahl Lake access road; straight across: CAUTION
- 2.2 turn right at lake trail and go about halfway around lake counter-clockwise
- 2.5 turn hard right up Stairway to Heaven
- 3.2 Bypass Nature Center, LEFT along park road
- 3.3 RIGHT thru fence then LEFT along Taylor Ridge Campground road
- 4.2 Stay LEFT on campground road, bypass Dogwood Circle
- 4.5 Arrive Playground Aid

- J Playground to Finish
- 3.8 miles
- +310/-690



From Playground, South thru the gate onto the horse trail

- 1.9 Exit horse trail RIGHT into the Slime
- 3.3 Cross the field & down the hill to gravel road
- $3.7\ \text{LEFT}$ across bridge then RIGHT to the Finish